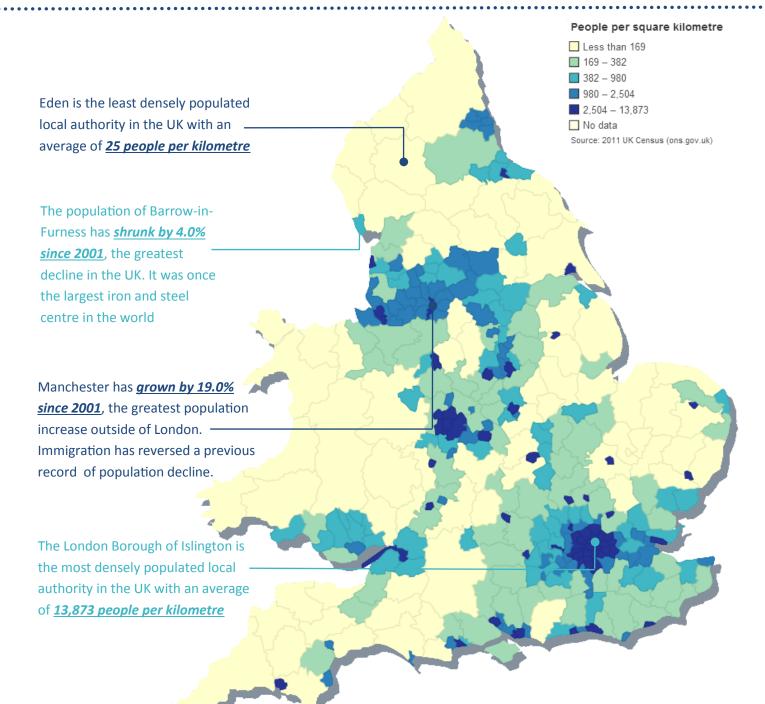
### www.geographyinthenews.rgs.org

Members only access to over 300 case studies and articles providing geographical interpretation to contemporary news stories

Royal Geographical Society with IBG

www.rgs.org

# **UK population distribution**



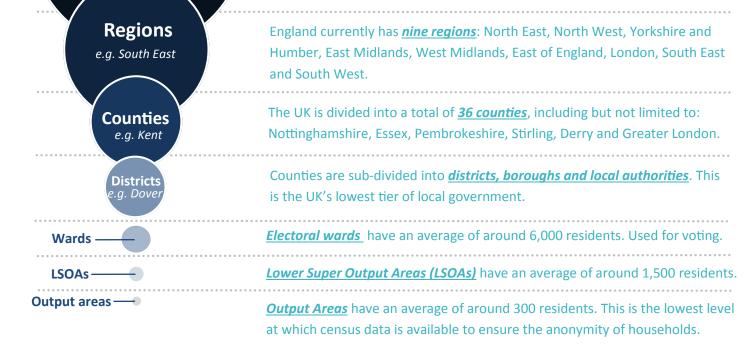
Map to show population density throughout England and Wales, by local authority. Source: 2011 UK Census (ONS)

## **Geography of the UK**

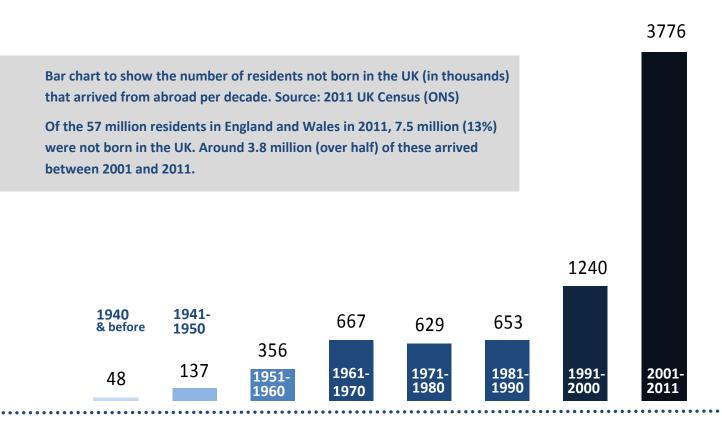
Countries

The UK census data is geographically located. This allows people to compare the characteristics of different areas. Data is available at a number of scales, from Countries down to 'Output Areas'. Here's how the scale works...

The UK has *four countries*: England, Wales, Scotland and Northern Ireland.



# **Boom in immigration**



### **Linguistic diversity**

1()

49

'main languages' in the UK. Defined as having more than 15,000 speakers. languages spoken in the London Borough of Hillingdon, the most linguistically diverse local authority in the UK.



people's first language is <u>**Polish.**</u> It is outspoken by only English and Welsh.

Native speakers: Selected first languages of residents of England and Wales



**147,000** people's first language is <u>French</u> 273,000 people's first language is <u>Punjabi</u>

## **Misleading data?**

**176,632** People nationwide claimed to be <u>'Jedi Knights'</u> according to the 2011 UK census, down from around 330,000 in 2001

= 1000 people

The UK census relies on people being honest. This has led to thousands claiming to follow the 'Jedi' religion of the fictional Star Wars goodies. In response to the closed question of 'what is your religion', people can answer 'Any other religion'. This then leads to an open-ended option of writing in your own self-defined answer.