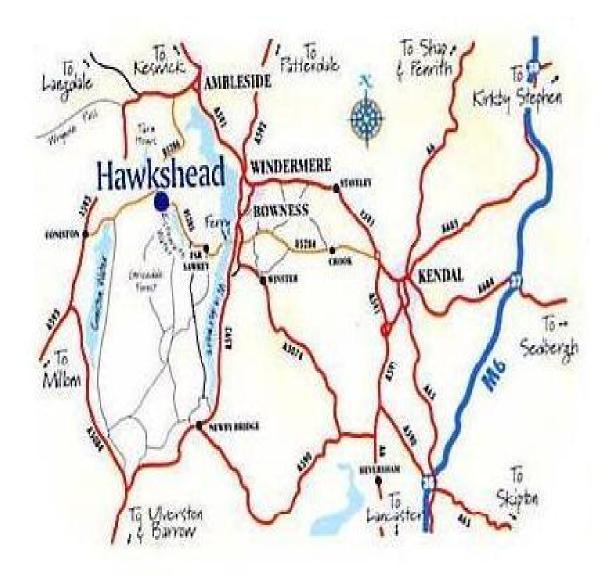


Objective of the fieldwork:

- To build practical fieldwork skills whilst learning in line with the AQA syllabus
- Build up a case study of managing honey pot sites in the Lake District.

### Route map




Take home a taste of the English Lakes

The Honey P

Huge selection of Quality Gift Foods

online shop available @ www.thehoneypotinhawkshead.co.uk





# **Risk Assessment**

Hazards identified (grouped by outcomes)		Persons at risk from exposure to hazard		Risk rating without controls in place	A Worst case outcome 1 2 3 4 5				B Likelihood / Probability 1 2 3 4 5				Risk rating with contro ls in place		
N 0.		Studen ts	Staf f	Worst case outcome	Incon venie nce	Min or injur y	Injur y/ illnes s	Maj or injur y	Fatalit y/ multip le	Unlike ly	Rarel y	Infre quent ly	Som etim es	ofte n	AXB
1	Slipper y rocks	V	V	4 x 3 = 12		V					V				4
2	Uneven surfaces	V	V	3 x 2 = 6											
3	Pollen	V	V	3 x 5 = 15			V				V				6
4	Traffic crossing roads	V	V	5 x 2 = 10					V	V					5
5	Car parks		V	2 x 2 = 4											
6	Ticks	V	V	1 x 2 = 2					V	V					
7	Transpo rt – on & off coach	V	V	2 x 1 = 2											
8 19 -	Contact with stranger		V	5 x 2 = 10											5

#### Major risks are:

- Latterbarrow slippery slopes due to footpath erosion
- Hawkshead flow of traffic, data collection
- Hill Top contact with strangers during interviews


# **Three locations:**

- Latterbarrow
- Hawkeshead
- Hill top

# At Latterbarrow we will...

- Describe the area
- Environmental Quality Survey
- Field sketch
- Sensory Activities
- Literature of Beatrix Potter

### Latterbarrow Images



Latterbarrow



The Langdale Pikes, Latterbarrow

## Hawkshead Images





#### Hawkshead Village

Beatrix Potter Gallery, National Trust

# Hill Top Images



Environmental Quality Surv	ey								Visitor Management				
Location:									Ways in which Hawkshead is being man	aged			
Time;,	Time: Date:			Weat	ner Conditio	ns:							
		3 = outstan	ding, 0 = neut	ral, -3 = poor				Fenced pathways					
Natural Features	3	2	1	0	-1	-2	-3	T check pathways					
Trees									1000 Mar 100				
Flowing water													
Bare rock													
Wildlife													
Natural sounds													
Man made features										Toilets hidden behind			
Buildings										lots of trees			
Hedges													
Tips/quarries/mines													
Roads													
Car parks													
Moving vehicles													
Paths/tracks													
Man made sounds								Polite notices for					
Man made smells								visitors to stay on		Litter bins			
Litter								footpaths					
Total Landscape Score:					-	-							

Impact of tourism on the Beatrix Potter honey pot sites Latterbarrow Field Sketch	Impact of Ionnism Location: Time: Date: Weather Conditions:
	1. First impressions of location (visually good, pleasing or poor, sights, smells, remote, busyadd further comments)
	2. Who are the tourists attracted to the site?
	Age:
	Nationality:
	3. Where have they come from? Carpark – seetax disks on cars
	4. How accessible is the location? How long are tourists expected to stay?
	5. List the type of services you can see?
	Business Extertainment Other
	6. Who are these services targeting?

# Follow up task

 Answer exam question on managing a National Park in an MEDC in key points using evidence from data collection and circulate answers across the class.